

Title: NEON User Guide to Soil inorganic nitrogen pools and transformations (NEON.DP1.10086)	Date: 09/18/2020
Author: Samantha Weintraub	Revision: B

# NEON USER GUIDE TO SOIL INORGANIC NITROGEN POOLS AND TRANSFORMATIONS (NEON.DP1.10086)

PREPARED BY	ORGANIZATION	
Samantha Weintraub	TOS	



Title: NEON User Guide to Soil inorganic nitrogen pools and transformations (NEON.DP1.10086)	Date: 09/18/2020
Author: Samantha Weintraub	Revision: B

# **CHANGE RECORD**

REVISION	DATE	DESCRIPTION OF CHANGE
Α	06/14/2018	Initial Release
В	09/01/2020	Added text on publication of soil inorganic N data alongside field collection metadata. Included more details regarding net rate calculations and expanded the discussion of quality issues and special considerations



Title: NEON User Guide to Soil inorganic nitrogen pools and transformations	
(NEON.DP1.10086)	

Revision: B

Date: 09/18/2020

# **TABLE OF CONTENTS**

Author: Samantha Weintraub

1	DESC	CRIPTION	1
	1.1	Purpose	1
	1.2	Scope	1
2	RELA	ATED DOCUMENTS AND ACRONYMS	2
	2.1	Associated Documents	2
	2.2	Acronyms	2
3	DATA	A PRODUCT DESCRIPTION	3
	3.1	Spatial Sampling Design	4
	3.2	Temporal Sampling Design	4
	3.3	Theory of Analytical Measurements	5
	3.4	Variables Reported	5
	3.5	Spatial Resolution and Extent	5
	3.6	Temporal Resolution and Extent	6
	3.7	Associated Data Streams	6
	3.8	Product Instances	6
	3.9	Data Relationships	7
	3.10	Special Considerations	7
4	DATA	A QUALITY	8
	4.1	Data Entry Constraint and Validation	8
	4.2	Automated Data Processing Steps	9
	4.3	Data Revision	10
	4.4	Quality Flagging	10
	4.5	Analytical Facility Data Quality	11
5	REFE	ERENCES	11
6	APP	ENDIX	11



Title: NEON User Guide to Soil inorganic nitrogen pools and transformations (NEON.DP1.10086)	Date: 09/18/2020
Author: Samantha Weintraub	Revision: B

# **LIST OF TABLES AND FIGURES**

Figure 1	Simple overview diagram of the nitrogen cycle. Reproduced from University of	
Califo	rnia Cooperative Extension	3
Figure 2	Layout for paired samples used to measure soil net N transformation rates	4
Figure 3	Schematic of the application used by field technicians to enter KCl extraction data	9



Title: NEON User Guide to Soil inorganic nitrogen pools and transformations (NEON.DP1.10086)	Date: 09/18/2020
Author: Samantha Weintraub	Revision: B

#### 1 DESCRIPTION

#### 1.1 Purpose

This document provides an overview of the data included in this NEON Level 1 data product, the quality controlled product generated from raw Level 0 data, and associated metadata. In the NEON data products framework, the raw data collected in the field - for example, soil temperature from a single collection event - are considered the lowest level (Level 0). Raw data that have been quality checked via the steps detailed herein, as well as simple metrics that emerge from the raw data are considered Level 1 data products.

The text herein provides a discussion of measurement theory and implementation, data product provenance, quality assurance and control methods used, and approximations and/or assumptions made during L1 data creation.

## 1.2 Scope

This document describes the steps needed to generate the inorganic nitrogen pools and net N transformation rate components of the L1 data product Soil physical and chemical properties, distributed periodic (DP1.10086.001). This includes the laboratory extraction procedures and chemical analyses involved in measuring soil extractable inorganic N concentrations and net N mineralization and nitrification rates. As of August 2020, the Soil inorganic nitrogen pools and transformations (DP1.10080.001), Soil chemical properties (DP1.10078.001), and Soil stable isotopes (DP1.10101.001) data products are being published as part of Soil physical and chemical properties, distributed periodic (DP1.10086.001). However, this User Guide is focused on the tables surrounding soil inorganic N measurements while two related Data Product User Guides detail field collection metadata and total soil C and N measurements.

This document also provides details relevant to the publication of the data products via the NEON data portal, with additional detail available in the files NEON Data Variables for Soil physical and chemical properties, distributed periodic (DP1.10086.001) (AD[05]) and NEON Categorical Codes for Soil physical and chemical properties, distributed periodic (AD[06]), provided in the download package for this data product.

This document describes the process for ingesting and performing automated quality assurance and control procedures on data collected and processed according to TOS Protocol and Procedure: Soil Biogeochemical and Microbial Sampling (AD[08]), or TOS Standard Operating Procedure: Wetland Soil Sampling (AD[09]) if the site is a wetland. The raw data that are processed in this document are detailed in the file NEON Raw Data Validation for Soil inorganic nitrogen pools and transformations, Level 0 (NEON.DP0.10080) (AD[04]), provided in the download package for this data product. Please note that raw data products (denoted by 'DPO') may not always have the same numbers (e.g., '10033') as the corresponding L1 data product.



Title: NEON User Guide to Soil inorganic nitrogen pools and transformations (NEON.DP1.10086)	Date: 09/18/2020
Author: Samantha Weintraub	Revision: B

# 2 RELATED DOCUMENTS AND ACRONYMS

# 2.1 Associated Documents

AD[01]	NEON.DOC.000001	NEON Observatory Design (NOD) Requirements
AD[02]	NEON.DOC.000913	TOS Science Design for Spatial Sampling
AD[03]	NEON.DOC.002652	NEON Level 1, Level 2 and Level 3 Data Products Catalog
AD[04]	Available with data download	NEON Raw Data Validation for Soil inorganic nitrogen pools and transformations, Level 0 (NEON.DP0.10080)
AD[05]	Available with data download	NEON Data Variables for Soil physical and chemical properties, distributed periodic (DP1.10086.001)
AD[06]	Available with data download	NEON Categorical Codes for Soil physical and chemical properties, distributed periodic
AD[07]	NEON.DOC.000906	TOS Science Design for Terrestrial Biogeochemistry
AD[08]	NEON.DOC.014048	TOS Protocol and Procedure: Soil Biogeochemical and Microbial Sampling
AD[09]	NEON.DOC.004130	TOS Standard Operating Procedure: Wetland Soil Sampling
AD[10]	NEON.DOC.000008	NEON Acronym List
AD[11]	NEON.DOC.000243	NEON Glossary of Terms
AD[12]	NEON.DOC.004825	NEON Algorithm Theoretical Basis Document: OS Generic Transitions
AD[13]	Available on NEON data portal	NEON Ingest Conversion Language Function Library
AD[14]	Available on NEON data portal	NEON Ingest Conversion Language

# 2.2 Acronyms

Acronym	Definition
KCI	potassium chloride
N	Nitrogen
NH <sub>4</sub> <sup>+</sup>	ammonium
NO <sub>3</sub>	nitrate
NO <sub>2</sub>	nitrite



Title: NEON User Guide to Soil inorganic nitrogen pools and transformations (NEON.DP1.10086)	Date: 09/18/2020
Author: Samantha Weintraub	Revision: B

#### 3 DATA PRODUCT DESCRIPTION

Soil inorganic nitrogen data provide information on soil cores collected using TOS Protocol and Procedure: Soil Biogeochemical and Microbial Sampling (AD[08]), or TOS Standard Operating Procedure: Wetland Soil Sampling (AD[09]) if the site is a wetland. Inorganic N measurements implement the guidelines and requirements described in the TOS Science Design for Terrestrial Biogeochemistry (AD[07]). All inorganic N data are reported at the spatial resolution of a single soil sample, which is collected from a unique x,y coordinate (+/- 0.5 meters) and horizon (mineral or organinc) within a NEON plot. The temporal resolution for each sample is a single collection date.

The goal is to measure the two dominant forms of inorganinc N in soil, ammonium  $(NH_4^+)$  and nitrate  $(NO_3^-)$ , as well as quantify *in-situ* net N transformation rates, namely mineralization and nitrification (Figure 1). Net rates are estimated using field-based incubations of either covered cores (the majority of plots) or buried bags (wetlands). In either case, 'initial' soil cores are collected and extracted with 2M potassium chloride (KCl) along with a set of procedural blanks. At the same time, a covered core (2" diameter) or buried bag (4 mm thick) is deployed at each x,y location (+/- 0.25 m from the initial sample). After a two-to-four week incubation period, depending on site climate and time of year, 'final' samples are recovered, then extracted with 2M KCl along with their own procedural blanks. Blank-corrected differences in final versus initial inorganic N concentrations can be used to calculate net N mineralization, while blank-corrected difference in final versus initial  $NO_3^-$  is net nitrification (Figure 1). Note that laboratory extraction metadata will be available for download prior to the inorganic N analytical data.

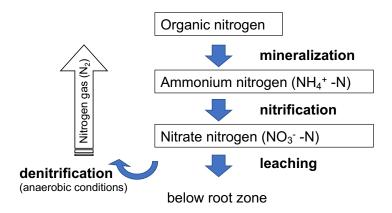


Figure 1: Simple overview diagram of the nitrogen cycle. Reproduced from University of California Cooperative Extension.

N is a key limiting nutrient in terrestrial ecosystems, and measurements of soil inorganic N pools and net N transformation rates help to reveal drivers of variation in nutrient availability and limitation, soil microbial activity, carbon-nitrogen interactions, and potential for nitrogen losses at the plot, site, and continental scales. They also provide essential data for understanding changes in soil and microbial N dynamics over time.



Title: NEON User Guide to Soil inorganic nitrogen pools and transformations (NEON.DP1.10086)	Date: 09/18/2020
Author: Samantha Weintraub	Revision: B

## 3.1 Spatial Sampling Design

Briefly, soils are sampled at all terrestrial NEON sites from three pre-determined, randomly assigned x,y locations per 40 x 40 meter plot. Soils are sampled to a maximum depth of 30 cm and separated by horizon type (mineral vs organic). Ten plots per site are sampled, four within the Tower airshed and six others distributed across the landscape and located in dominant vegetation types. See AD[02] for further details on the NEON spatial design and the associated Data Product User Guide for Soil physical and chemical properties, distributed periodic for more information on the soil sampling spatial design.

Two sub-locations at each x,y are sampled - one for the initial core, which is subsampled for other chemistry and microbial measurements, and another in close proximity for the incubated sample (Figure 2).

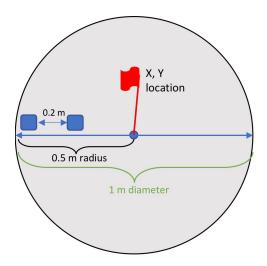


Figure 2: Layout for paired samples used to measure soil net N transformation rates.

## 3.2 Temporal Sampling Design

Analyses of inorganic N pools and transformation rates occur on an every-5-years interval at each terrestrial NEON site. During 'on' years, sampling occurs at least once at all sampling sites (8-10 Observatory-wide) during the local period of historic peak greenness. At nearly all sites, N transformation measurements occur two additional times, usually bracketing the peak greeness window and aimed to capture seasonal transitions in plant and microbial activity. Sampling frequency is reduced in arctic and boreal sites, which are only sampled during peak greenness.

Within 1 day of collection, initial and final soil samples are extracted with 2M KCl (along with a set of procedural blanks), filtered, and frozen. At the same time, soil subsamples are also measured for soil moisture. Once the initial/final set have both been processed, sample and blank extracts are shipped frozen to an external laboratory for analysis. Note that laboratory extraction metadata and soil moisture values will be available for download prior to inorganic N analytical data.



Title: NEON User Guide to Soil inorganic nitrogen pools and transformations (NEON.DP1.10086)	Date: 09/18/2020
Author: Samantha Weintraub	Revision: B

## 3.3 Theory of Analytical Measurements

Ammonium is measured using the salicylate-nitroferricyanide method, and nitrate + nitrite is measured using cadmium reduction and sulfanilamide, both on an autoanalyzer. For the latter, NEON samples are not run with and without the reduction step, thus all measurements are actually nitrate + nitrite. That said, nitrite is often a minor constitutent of natural soils.

NEON partners with external laboratories to conduct these analyses. Standard operating procedures (SOPs) from external labs can be found in the NEON Data Portal document library (http://data.neonscience.org/documents), in the External Lab Protocols > Terrestrial Biogeochemistry section. Many labs analyze a percentage of samples in duplicate in order to monitor internal consistency and repeatability. In these instances, NEON passes along replicate analyses in case the uncertainty information is of interest. Before using the data, end users may wish to remove or average the information from analytical replicates, by taking 'mean' or 'first' of all measurements of a given analyte associated with the same sampleID.

Both ammonium and nitrate + nitrite concentrations are reported in units of milligrams nitrogen per milliliter KCl. In order to blank-correct the data, then calculate micrograms N per gram dry soil (per day for net rates), users will need to combine data from several of the tables that come in the data product download package, then conduct a series of simple calculations. These calculations are described in the Appendix. Additionally, an R package to perform the calculations is available here: https://github.com/NEONScience/NEON-Nitrogen-Transformations.

#### 3.4 Variables Reported

All variables reported from the NEON or external laboratory technician (LO data) are listed in the file NEON Raw Data Validation for Soil inorganic nitrogen pools and transformations, Level 0 (NEON.DP0.10080) (AD[04]). All variables reported in the published data (L1 data) are also provided separately in the file NEON Data Variables for Soil physical and chemical properties, distributed periodic (DP1.10086.001) (AD[05]).

Field names have been standardized with Darwin Core terms (http://rs.tdwg.org/dwc/; accessed 16 February 2014), the Global Biodiversity Information Facility vocabularies (http://rs.gbif.org/vocabulary/gbif/; accessed 16 February 2014), the VegCore data dictionary (https://projects.nceas.ucsb.edu/nceas/projects/bien/wiki/VegCore; accessed 16 February 2014), where applicable. NEON TOS spatial data employs the World Geodetic System 1984 (WGS84) for its fundamental reference datum and GEOID09 for its reference gravitational ellipsoid. Latitudes and longitudes are denoted in decimal notation to six decimal places, with longitudes indicated as negative west of the Greenwich meridian.

Some variables described in this document may be for NEON internal use only and will not appear in downloaded data.

#### 3.5 Spatial Resolution and Extent

The finest resolution at which spatial data are reported is a unique x,y sampling location within a NEON plot.



Title: NEON User Guide to Soil inorganic nitrogen pools and transformations (NEON.DP1.10086)	Date: 09/18/2020
Author: Samantha Weintraub	Revision: B

**sampleID** (unique ID given to the individual soil sampling location and horizon, based on x,y coordinates relative to the southwest corner of the plot)  $\rightarrow$  **plotID** (ID of plot within site)  $\rightarrow$  **siteID** (ID of NEON site)  $\rightarrow$  **domainID** (ID of a NEON domain).

The basic spatial data included in the data downloaded include spatial location and elevation of the *centroid* of the plot where sampling occurred, plus associated uncertainty due to GPS error and plot width. Shapefiles of all NEON Terrestrial Observation System sampling locations can be found in the Document Library: http://data.neonscience.org/documents.

To derive a more precise estimate of the location of each x,y soil sampling location, users can join inorganic N data to field collection metadata for associated samples and then follow the instructions contained in the associated Data Product User Guide for Soil physical and chemical properties, distributed periodic.

#### 3.6 Temporal Resolution and Extent

The finest resolution at which temporal data are reported is the **collectDate**. The total number of sampling events per year per site will be 1-3. Sampling will be conducted once every 5 years per site. The NEON Data Portal currently provides data in monthly files for query and download efficiency. Queries including any part of a month will return data from the entire month. For code resources to work with these files, see Data Relationships (3.9).

#### 3.7 Associated Data Streams

**sampleID** is the linking variable that can be used to join inorganic N data to field collection metadata and measurements of soil moisture. Soils measured for inorganic N during peak greenness are also analyzed for total organic C and total N. These measurements are discussed in detail in the Data Product User Guide for Soil chemical properties and Soil stable isotopes, and **sampleID** is the linking variable to join across tables. Moreover, soils are also analyzed to produce several microbial data products. These are discussed in detail in the associated Data Product User Guide for Soil physical and chemical properties, distributed periodic.

Users may wish to link soil inorganic N pool and transformation rate data to other biogeochemical pools and fluxes measured at the site during the same year (litter chemistry, foliar chemistry, etc). In some cases, measurements will be coincident at the plot level, and different measurement streams can be joined using the **plotID** variable. In other cases, data will not overlap in space and users may need to take site-level means and join using **siteID**, or use other spatially explicit approaches to align the data.

#### 3.8 Product Instances

A maximum of 10 plots will be sampled per site. For each soil horizon present (maximum of 2, organic and mineral), 3 samples will be collected per plot per initial or final collection event, with 2 events per



Title: NEON User Guide to Soil inorganic nitrogen pools and transformations (NEON.DP1.10086)	Date: 09/18/2020
Author: Samantha Weintraub	Revision: B

bout. Since sites will have 1-3 sampling bouts per year, this will result in 60-360 unique soil samples extracted for inorganic N per site. Approximately 9 terrestrial NEON sites per year will be sampled for inorganic N pools and net transformation rates. Thus, we expect 540-3,240 data records (excluding procedural blanks) per year.

### 3.9 Data Relationships

TOS Protocol and Procedure: Soil Biogeochemical and Microbial Sampling dictates that each soil sample yields a unique **sampleID** per horizon per collectDate (day of year, local time). Each sample is then subsampled and extracted for inorganic N yielding a corresponding **kclSampleID**. Thus, a record from sls\_soilCoreCollection may have zero or one child records in the ntr\_internalLab table. The information needed to link procedural blanks with sample KCl extracts is provided in ntr\_externalLabBlanks. Each child record from ntr\_internalLab may appear from zero to two times in the ntr\_externalLab table. Most will appear once, but some may appear twice if analytical replicates were conducted. The associated field collection metadata as well as measurements of soil moisture, pH, and bulk carbon and nitrogen appear in other tables that are described in related Data Product User Guides. Duplicates and/or missing data may exist where protocol or data entry abberations have occurred; *users should check data carefully for anomalies before joining tables*.

ntr\_internalLab.csv - > One record expected per **sampleID**, generates a single **kclSampleID** used to measure inorganic N concentrations

ntr\_internalLabBlanks.csv - > One record expected per **kclReferenceID**, used to track which procedural blanks are associated with a batch of samples

ntr\_externalLab.csv - > One record expected per **kclSampleID** x **analyticalRepNumber** combination, associated with ammonium and nitrate + nitrite concentration measurements in KCl extracts

ntr\_externalSummary.csv -> One record expected per **analyte** x **sampleType** x **laboratoryName** x **qaReportingStartDate** combination, used to associate sample data with relevant uncertainty values.

Identifiers and barcodes are generated for each sample. Physical sample material is discarded once all analyses are complete.

Data downloaded from the NEON Data Portal are provided in separate data files for each site and month requested. The neonUtilities R package contains functions to merge these files across sites and months into a single file for each table described above. The neonUtilities package is available from the Comprehensive R Archive Network (CRAN; https://cran.r-project.org/web/packages/neonUtilities/index.html) and can be installed using the install.packages() function in R. For instructions on using neonUtilities to merge NEON data files, see the Download and Explore NEON Data tutorial on the NEON website: https://www.neonscience.org/download-explore-neon-data

# 3.10 Special Considerations

1. Linking variables: For paired initial and final (incubated) cores, sampleIDs differ only by collectDate as the plot, x,y location and horizon are the same. Sample pairs can be linked through the **incubationPairID** field. Samples should be associated with their corresponding procedural blanks using



Title: NEON User Guide to Soil inorganic nitrogen pools and transformations (NEON.DP1.10086)	Date: 09/18/2020
Author: Samantha Weintraub	Revision: B

the **kclReferenceID** field, which then is linked to individual blank IDs in the ntr\_internalLabBlanks table. The dates in the blank identifiers reflect the date of lab processing, not field collection, and hence often differ from the dates in associated samples because extractions occur the following day.

- 2. Nitrite contamination and negative values: In some cases, blank-corrected concentrations appear negative, meaning more inorganic N was detected in procedural blanks compared to samples. Slightly negative values near method detection limits (0.01-0.02) can be considered equivalent to zero, but significant negative values suggest something else is occurring. Extensive troubleshooting of sample sets from 2018-19 suggest that some batches of KCl used by NEON had high levels of nitrite, which is chemodenitrified (abiotically converted to nitrogen gas and lost) in the presence of soil, but not in blanks (Homyak et al. 2015). This artifact is what leads to the significant negative values and greatly reduces sensitivity of the method, especially relevant for low concentration sites. Starting in 2020, ultrapure bioreagent KCl with consistently low nitrite is used for all extractions, and this should mostly clear up the issue. Sample values with concentrations significantly lower than blanks are flagged, as noted in Quality Flagging (4.4) below.
- 3. Missing data: Records from the sls\_soilCoreCollection field metadata table may not appear in the downstream tables if samples were lost or discarded before they could be processed in the lab. For soil moisture, there is one site, TALL, where moisture data were not collected for any of the incubated samples from 2017. As such, net N transformation rates in micrograms N per gram dry soil per day cannot readily be calculated for these records.
- 4. Alaska-specific consideration: Beginning in 2018 the process for differentiating between organic soil and litter in arctic tundra and boreal sites was revised to more accurately reflect the slow rates of decomposition and extensive fibric organic soil layers. The earlier method may have thus resulted in a portion of the top-most fibric material being excluded from O-horizon soil samples, and could have impacted the top and bottom depths reported. TOOL was the only artic site that measured inorganic N prior to 2018, but users should use caution when comparing these data from TOOL collected before and after 2018.

# 4 DATA QUALITY

#### 4.1 Data Entry Constraint and Validation

Many quality control measures are implemented at the point of data entry within a mobile data entry application or web user interface (UI). For example, data formats are constrained and data values controlled through the provision of dropdown options, which reduces the number of processing steps necessary to prepare the raw data for publication. A schematic of the data entry application design for internal lab processing of KCl extracts is depicted in Figure 3. An additional set of constraints are implemented during the process of ingest into the NEON database.

The product-specific data constraint and validation requirements built into data entry applications and database ingest are described in the document NEON Raw Data Validation for Soil inorganic nitrogen



Title: NEON User Guide to Soil inorganic nitrogen pools and transformations (NEON.DP1.10086)	Date: 09/18/2020
Author: Samantha Weintraub	Revision: B

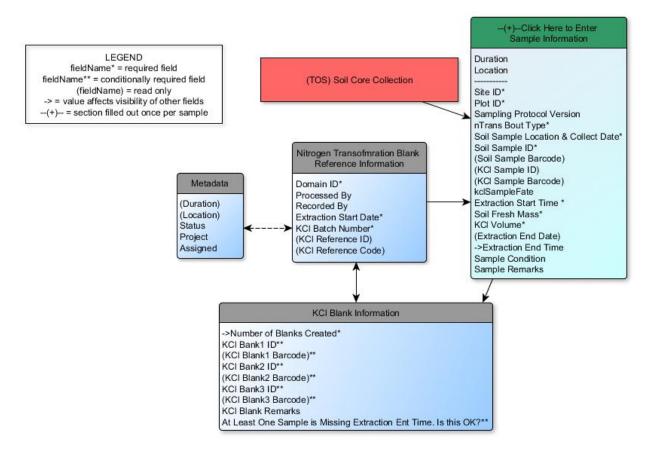


Figure 3: Schematic of the application used by field technicians to enter KCl extraction data

pools and transformations, Level 0 (NEON.DP0.10080), provided with every download of this data product. Contained within this file is a field named 'entryValidationRulesForm', which describes syntactically the validation rules for each field built into the data entry application. There is also a field named 'entry-ValidationRulesParser', which described the validation rules for external labs that submit spreadsheets to the NEON database. Data entry constraints are described in Nicl syntax in the validation file provided with every data download, and the Nicl language is described in NEON's Ingest Conversion Language (NICL) specifications ([AD[14]).

## 4.2 Automated Data Processing Steps

Following data entry into a mobile application or web user interface, the steps used to process the data through to publication on the NEON Data Portal are detailed in the NEON Algorithm Theoretical Basis Document: OS Generic Transitions (AD[12]).



Title: NEON User Guide to Soil inorganic nitrogen pools and transformations (NEON.DP1.10086)	Date: 09/18/2020
Author: Samantha Weintraub	Revision: B

#### 4.3 Data Revision

All data are provisional until a numbered version is released; the first release of a static version of NEON data, annotated with a globally unique identifier, is planned to take place in 2020. During the provisional period, QA/QC is an active process, as opposed to a discrete activity performed once, and records are updated on a rolling basis as a result of scheduled tests or feedback from data users. The Change Log section of the data product readme, provided with every data download, contains a history of major known errors and revisions.

# 4.4 Quality Flagging

The **dataQF** field in each data record is a catch-all quality flag for known errors applying to the record, added by NEON Science upon data review. See below for an explanation of **dataQF** codes specific to inorganic N data. If more than one value applies, all are listed and separated by pipes (|).

- In 2017, Type II (1 Mohm) water was used to create 2M KCl solutions and conduct extractions.
  However, this purity is not sufficient and Type I water (18.2 Mohm) has been used for all bouts conducted from 2018 onward. 2017 data was thus collected using a deprecated method and has been flagged accordingly.
- 2. Related to this issue, some sites that used Type II water in 2017 had extremely high N concentrations in blanks (> 1 mg/L), leading to unusable data. These values have been set to NA and the sample sets are flagged as described below.
- 3. There was a method change for Alaska soil sampling as noted above in Special Considerations (3.10), data have been flagged accordingly.

fieldName	value	definition
dataQF	deprecatedMethod	Data generated using deprecated procedures; Type II water
dataQF	concDataRemoved	Extremely high blank values from Type II water leading to non-sensical concentration data, values set to NA
dataQF	alaska Deprecated Method	Different methods used for measuring litter depth and the boundaries between soil horizons prior to 2018, use caution when comparing measurements to data collected in 2018 and later

Additionally, several other condition and quality fields have been added to the data over time in order to communicate anomalous sample conditions, anlytical results, or method deviations. In the fields **ammoniumNQF** and **nitrateNitriteNQF**, the entry 'blank value outlier' means a blank was flagged as an outlier compared to the other replicates and concentration values were removed. An entry of 'blanks exceed



Title: NEON User Guide to Soil inorganic nitrogen pools and transformations (NEON.DP1.10086)	Date: 09/18/2020
Author: Samantha Weintraub	Revision: B

sample value' is used when concentration values blank-correct to significantly less than zero (as discussed in Special Considerations (3.10)), though the values are retained. Definitions for all of the categorical codes used for these fields are included in the file NEON Categorical Codes for Soil physical and chemical properties, distributed periodic (AD[06]), provided in the download package for this data product. Fields have been added over time and entries may be missing in older data.

#### 4.5 Analytical Facility Data Quality

External laboratories that generate inorganic N data for NEON include standards run as unknowns along-side samples in order to gauge run acceptability. Long-term analytical precision and accuracy of these analyses are reported to allow users to interpret and analyze inorganic N data in the context of their uncertainty ranges. The data table ntr\_externalSummary, which is available in the data product expanded package, contains the long-term precision and accuracy of lab analyses.

For further information about individual laboratory QA procedures, refer to the lab-specific SOPs found in the NEON Data Portal document library (http://data.neonscience.org/documents), External Lab Protocols > Terrestrial Biogeochemistry section. NEON's Calibration/Validation department has regular procedures for auditing the quality assurance of external laboratories and their reports are also available to data users.

#### **5 REFERENCES**

Homyak, P.M., Vasquez, K.T., Sickman, J.O., Parker, D.R. and Schimel, J.P. (2015). Improving Nitrite Analysis in Soils: Drawbacks of the Conventional 2 M KCl Extraction. Soil Science Society of America Journal, 79: 1237-1242. doi:10.2136/sssaj2015.02.0061n.

## 6 APPENDIX

In order to estimate blank-corrected N concentrations in KCl extracts, then convert to micrograms N per gram dry soil (per day for net rates), users will need to combine data from four tables, then conduct a series of simple calculations. Note that this cannot be done until N concentration data are available, and sometimes this lags behind laboratory extraction metadata and soil moisture. The steps entailed in the calculations are detailed below. For users comfortable with R, there is a simple R package that will conduct these calculations for you, available for download here: https://github.com/NEONScience/NEON-Nitrogen-Transformations. The def.calc.ntrans function creates several new terms not contained in the file NEON Data Variables for Soil physical and chemical properties, distributed periodic (DP1.10086.001) (AD[05]), thus they are defined below:



Title: NEON User Guide to Soil inorganic nitrogen pools and transformations (NEON.DP1.10086)	Date: 09/18/2020
Author: Samantha Weintraub	Revision: B

fieldName	definition	units
blank1ID	identifier of the first blank associated with a set of samples	NA
blank1NH4	ammonium - N concentration of the first blank associated with a set of samples	milligrams per liter
blank1NO3	(nitrate + nitrite) - N concentration of the first blank associated with a set of samples	milligrams per liter
blank2ID	identifier of the second blank associated with a set of samples	NA
blank2NH4	ammonium - N concentration of the second blank associated with a set of samples	milligrams per liter
blank2NO3	(nitrate + nitrite) - N concentration of the second blank associated with a set of samples	milligrams per liter
blank3ID	identifier of the third blank associated with a set of samples	NA
blank3NH4	ammonium - N concentration of the third blank associated with a set of samples	milligrams per liter
blank3NO3	(nitrate + nitrite) - N concentration of the third blank associated with a set of samples	milligrams per liter
blankNH4mean	mean ammonium - N concentration of the blanks associated with a set of samples	milligrams per liter
blankNO3mean	mean (nitrate + nitrite) - N concentration of the blanks associated with a set of samples	milligrams per liter
kclAmmoniumN BlankCor	blank-corrected ammonium - N concentration concentration of a sample, set to zero if negative	milligrams per liter
kclNitrateNitriteN BlankCor	blank-corrected (nitrate + nitrite) - N concentration concentration of a sample, set to zero if negative	milligrams per liter
soilDryMass	dry mass of soil used for KCl extractions	grams
soilAmmoniumNug PerGram	extractable ammonium - N content in sample	micrograms N per gram soil
soilNitrateNitriteNug PerGram	extractable (nitrate + nitrite) - N content in sample	micrograms N per gram soil
soilInorganicNug PerGram	extractable inorganinc N content in sample	micrograms N per gram soil
netNminugPerGram PerDay	net N mineralized over the course of the incubation	micrograms N per gram soil per day
netNitugPerGram PerDay	net nitrification over the course of the incubation	micrograms N per gram soil per day

For users who wish to conduct the N transformation calculations on their own, the following table lists the key variables needed as inputs and in which data product tables they are found.



Title: NEON User Guide to Soil inorganic nitrogen pools and transformations (NEON.DP1.10086)	Date: 09/18/2020
Author: Samantha Weintraub	Revision: B

tableName	fieldName	units
ntr_externalLab	kclAmmoniumNConc	milligrams per liter
ntr_externalLab	kclNitrateNitriteNConc	milligrams per liter
ntr_internalLabBlank	skclReferenceID	NA
ntr_internalLab	incubationLength	days
ntr_internalLab	kclVolume	milliliters
ntr_internalLab	soilFreshMass	grams
sls_soilMoisture	dryMassFraction	unitless

Before conducting the calculations, users may wish to review the data product tables and decided whether they'd like to remove/ignore any values with anomolous **sampleCondition** or **dataQF** values. Additionally, they may want to exclude concentration values in ntr\_externalLab with specific **ammoniumNQF** or **nitrateNitriteNQF** values. Note that the possibility to exclude data for specific condition or QF values is part of the def.calc.ntrans function described above.

#### Step-by-step calculations:

1. Calculate mean blank ammounium - N concentration for each sample set using the 1-3 blanks associated with each **kclReferenceID**.

$$\overline{(NH_4^+ - N)_B} = \frac{(NH_4^+ - N)_{B1} + \dots + (NH_4^+ - N)_{Bn}}{n}$$

2. Calculate mean blank (nitrate + nitrite) - N concentration for each sample set using the 1-3 blanks associated with each kclReferenceID. (nitrate + nitrite) - N is abbreviated as  $NO_3^-$ -N in the equations below.

$$\overline{(NO_{3}^{-}-N)_{B}}=\frac{\left(NO_{3}^{-}-N\right)_{B1}+\cdots+\left(NO_{3}^{-}-N\right)_{Bn}}{n}$$

3. Calculate corrected ammonium - N concentrations for each sample by subtracting the mean value of the blanks for that sample set (use the **kclReferenceID** to associated samples with blanks). If analytical replicates were conducted, either take the mean value or keep only one of the reps.

$$\left(NH_{4}^{+}-N\right)_{cor}=(NH_{4}^{+}-N)_{Sam}-\overline{(NH_{4}^{+}-N)_{B}}$$

4. Calculate corrected (nitrate + nitrite) - N concentrations for each sample by subtracting the mean value of the blanks for that sample set (use the **kclReferenceID** to associated samples with blanks). If analytical replicates were conducted, either take the mean value or keep only one of the reps.

$$\left(NO_{3}^{-}-N\right)_{cor}=\left(NO_{3}^{-}-N\right)_{Sam}-\overline{\left(NO_{3}^{-}-N\right)_{B}}$$



Title: NEON User Guide to Soil inorganic nitrogen pools and transformations (NEON.DP1.10086)	Date: 09/18/2020
Author: Samantha Weintraub	Revision: B

5. Convert the **soilFreshMass** used in KCl extractions to soil dry mass by multiplying by the **dryMassFraction**.

$$soilDryMass = soilFreshMass*dryMassFraction$$

6. Convert to micrograms ammonium - N per gram soil by multiplying the corrected ammonium - N concentration by the **kclVolume** used in extractions and dividing by the soil dry mass calculated in the step above.

$$\left(NH_{4}^{+}-N\right)_{soil} = \frac{\left(NH_{4}^{+}-N\right)_{cor}*kclVolume}{soilDruMass}$$

7. Convert to micrograms (nitrate + nitrite) - N per gram soil by multiplying the corrected (nitrate + nitrite) - N concentration by the **kclVolume** used in extractions and dividing by the soil dry mass calculated above.

$$\left(NO_{3}^{-}-N\right)_{soil} = \frac{\left(NO_{3}^{-}-N\right)_{cor}*kclVolume}{soilDruMass}$$

- 8. Use the incubationPairID and nTransBoutType variables to arrange cores in initial and final pairs.
- 9. Calculate net N mineralization using a core pair as follows: total inorganic N in final core minus total inorganic N in initial core, divided by **incubationLength** of the final core.

$$netNmin = \frac{((NH_4^+ - N)_{cor} + (NO_3^- - N)_{cor})_{final} - ((NH_4^+ - N)_{cor} + (NO_3^- - N)_{cor})_{initial}}{incubationLength}$$

10. Calculate net nitrification using a core pair as follows: (nitrate + nitrate) - N in final core minus (nitrate + nitrate) - N in initial core, divided by **incubationLength** of the final core.

$$netNit = \frac{((NO_3^- - N)_{cor})_{final} - ((NO_3^- - N)_{cor})_{initial}}{incubationLength}$$